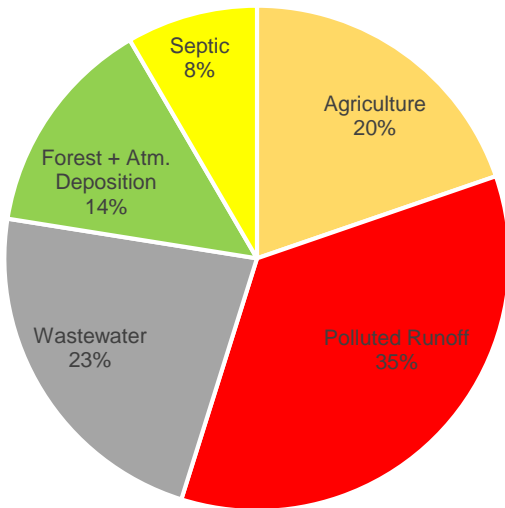
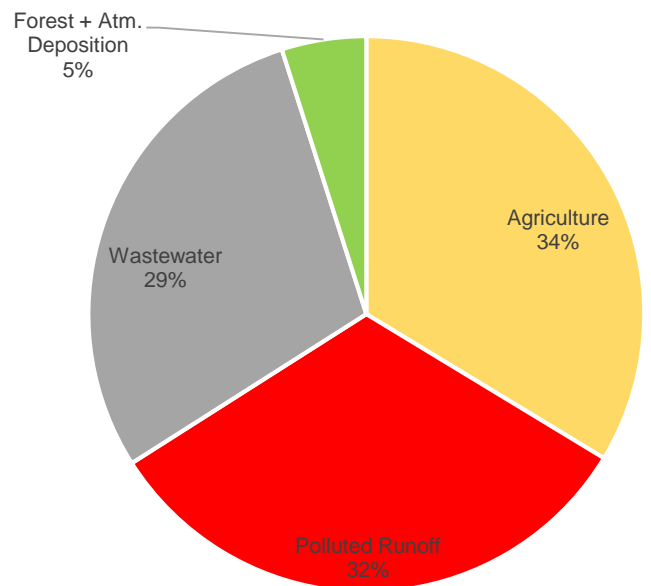


Upper Patuxent River Bay Segment (Includes Little Patuxent and Upper Patuxent Rivers)

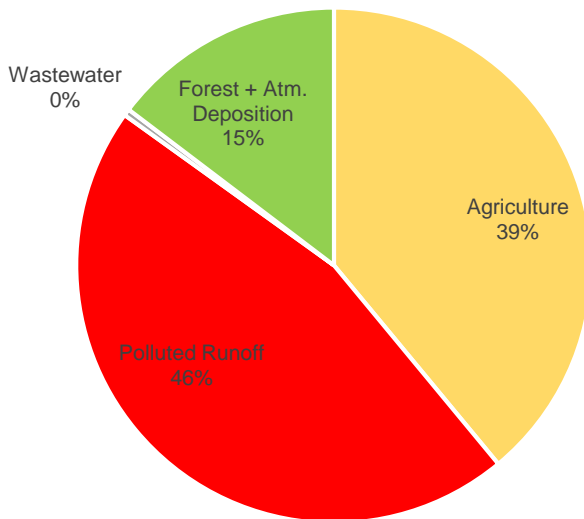
2011 Progress Run Modeled Loads
Nitrogen (lbs)



2011 Progress Run Modeled Loads
Phosphorus (lbs)



2011 Progress Run Modeled Loads
Suspended Sediment (lbs)



The Patuxent River is polluted by nitrogen, phosphorus and sediment and is listed on the Maryland Department of the Environment's impaired waters list, meaning it does not meet the water quality standards for its designated purpose.

